Facilitation of Air Traffic Control via OCR-based Aircraft Registration Number Extraction

Dimitrios G. Vidakis^{1,2,*}, Dimitrios I. Kosmopoulos³

 ¹Technological Educational Institute Crete, Department of Informatics Engineering, 71004 Heraklion, Greece
 ² Hellenic Air Navigation Services Provider (HANSP) – Hellenic Civil Aviation Authority (HCAA)
 ³ University of Patras, Department of Cultural Heritage Management and New Technologies, 30100, Agrinio, Greece

* d18c@hcaa.gr

Abstract: To identify any aircraft in the world, it is sufficient to read its registration number. This number is a unique identifier, and offers valuable information, in the same way a car registration number does. In this work we present the results of our feasibility study towards a simple, yet very efficient and effective system to identify aircrafts using video-Optical Character Recognition acquired by off-the-shelf cameras. We used several videos under realistic conditions at the Heraklion airport during high-season and we achieved very promising results. We claim that there is much room for the development of a low-cost airport surface monitoring system based on standard cameras, which can complement high-cost radars.

1. Introduction

In accordance with the International Civil Aviation Organization (ICAO), all aircrafts must be recorded in a national aeronautical authority and must carry proof of such registration (ICAO Annex 7) [1]. Usually an aircraft registration number is printed on a non-flammable plate embedded in the fuselage of the aircraft to specify the identity of the aircraft. This number consists of a prefix, which represents the registration country, and a suffix; these are typically separated by a hyphen (e.g., SX-ARD). According to international air navigation organizations, such as the Federal Aviation Authority (FAA), the registration number is located between the horizontal stabiliser and the wing (Fig. 1).



Fig. 1. Registration number position

Since the location of the registration number is more or less known in advance, it would be feasible to identify it using a low-cost, computer vision system. Application of vision systems to ATM (Air Traffic Management) for detection and identification of aircraft in the vicinity of an airport has been an area of research for some years, see, e.g., [2] [3] [4] [5] [6] [7] [8].

In some cases, identifying an aircraft on the ground is as important as in the air. It's not unusual that the naked eye just isn't enough as demonstrated in Fig. 1, which represents the air traffic controller's view from the airport control tower in Heraklion "Nikos Kazantzakis" International Airport. (Greece) and it needs assistance from machine vision. In the past, a variety of approaches for aircraft identification have been presented. Some of them are quite effective, but they incur high operation costs e.g., [9]. This makes them less attractive, especially for medium to small airports. Even large airports sometimes have a need for supplementary systems in low-coverage areas.

A computer vision system able to identify aircrafts by using their registration number offers a very simple and costeffective solution. Such a system could serve the control tower and the airport in general, in the following ways:

- monitoring of aircraft movements in the airport;
- fast information delivery to everyone involved;
- monitoring of aircrafts enlisted in 'blacklists';

• monitoring of aircrafts landed unauthorised, e.g., when airports are closed;

• detection of aircraft suspected of any irregularities, such as "emitting noise above permissible limits";

• detection of aircrafts involved in runway incursion incidents.

The contribution of this work is two-fold:

• We present a standalone cost-effective system to monitor online and to identify the registration number of an aircraft in the vicinity of an airport, by using standard cameras and Optical Character Recognition (OCR). As far as we know, such a system does not exist and is innovative. To prove the potential of this method, tests were made using real-life aircraft movements in Heraklion Nikos Kazantzakis Airport in Greece. • We provide a database of aircraft videos for researchers who wish to extend our results. This is the only such public database that we are aware of.

The following section presents the state of the art on aircraft identification and related applications in airports. Section 3 describes the OCR library and section 4 presents the proposed method. Section 5 presents the experimental results from real life airport traffic. In section 6 there is a discussion about the difficulties of the project. The paper concludes with section 7 stating the possible future developments.

2. Related work

Aircraft identification plays a crucial role in the air and ground traffic control. Several aircraft identification systems have been proposed to address this need. However, most of these systems suffer from high acquisition and maintenance costs. That makes them unaffordable for many medium-tosmall airports. Furthermore, even in large airports, which can afford high-tech equipment, there are blind spots created by buildings and other facilities that create gaps in the surface radar image. To fix them by extra radars is rather inefficient. Finally, all of the state-of-the-art systems require the installation of onboard equipment. The most popular such systems are described in the following.

The Surface Movement Radar (SMR) [10] is a system used by air traffic controllers to detect and guide aircrafts and other vehicles on the airport surface. It is the most popular airport surveillance system at the moment. It has high accuracy (7.5m), high scanning frequency (1Hz) and large target detection analysis (below 20 meters). It transmits wavelength pulses with period of 40 nsec, in the band of xrays or microwaves with very narrow beam (about 0.250).

The Automatic Dependent Surveillance Broadcast (ADS-B) [11] combines location through Global Navigation Satellite Systems (GNSS) and conventional telecommunication routes between stations. The aircrafts carry special equipment and send their GNSS position combined with flight details to other aircrafts in their area, to the ADS-B ground station and to the corresponding satellite. The combined position data and flight characteristics are transferred to the controller display. This system is considered the most promising system to replace surface radar (SMR).

Due to cost considerations, computer vision systems have been researched, but still their use as aircraft detection/identification or tracking systems is very limited. In the following we present some of the most relevant works.

The INTERVUSE project [12] used video cameras to detect the presence of an aircraft or other vehicles. It used Integrated Radar, Flight plan and digital video data fusion for Advanced – Surface Movement Guidance and Control Systems (A-SMGCS). It could not actually identify aircrafts or their registration number, but it could be potentially helpful as gap filler for a surface radar system. The system was tested in two airports, Manheim Airport and Thessaloniki International Airport. Its main advantages were: (a) The system did not need high data rate between the camera and machine vision processor (MVP), so there was no need for high definition data link. (b) The MVP could control closed loop optical camera such as brightness, gain and electronic zoom. (c) The system was easily portable. Its main drawback was that it needed supplement from surface radar, as well as data from the aircraft's flight plan. Problems were observed when the aircraft remained stationary for a long time, because it incorporated the background and when there were sudden changes in lighting and reduced visibility.

Thirde et al [13] presented a camera network for visual surveillance of the aircraft parking. That system used eight cameras with overlapping recording scenes. The cameras covered mostly the right part of the aircraft, where all processes take place (loading, unloading luggage). The system architecture comprised a scene-tracking section and a scene-understanding section. The scene- tracking section was responsible for detecting, recording and classification of objects of aircraft parking space. The scene-understanding section was responsible for identifying the activities on the ground. This system was presented under AVITRACK (automated surveillance of airport aprons) project. The system was able to recognise the processes and movements of vehicles and people around an aircraft over long periods of time in real time. The results were encouraging, but there were several limitations concerning mainly the detection and identification of moving targets.

Another line of research deals with the aircraft classification using image or radar data, which is different from aircraft identification that we do. Six aircraft types were identified in Dudani [6] using binary images and later Hudson and Psaltis [14] identified 24 aircraft types by using simple correlation measures of radar data. Mitchell and Westerkamp used a statistical approach to extract features from radar data. Straub [8] proposed a scheme for detecting and classifying aircrafts using image features like SIFT/SURF. However it can only be used for aircraft type classification and not and it is only qualitatively evaluated. Saghafi, et al [15] introduced a method of classifying an aircraft by its silhouette using a neural network. They used optical and infrared cameras which recorded images from different distances and view angles. Using a multi-layer neural network and photos from a 3D aircraft model database, over 90% recognition rate in real conditions was achieved.. Similarly, Ali and Choudhry [3] evaluated neural network architectures for detecting and classifying different aircrafts using a video docking system.

Besada, et al [2] is probably the most similar work to ours and its results are also presented in Besada et al [5] and Berlanga et al [4]. It presented a method to identify the aircraft by reading its registration number in high contrast areas using OCR. A database including all identification numbers was additionally used to find the closest match. There are significant differences to our approach. Firstly, [2] assumes that there is a detection system that provides the most relevant image; in their experiments this task was done manually In contrast we relax this requirement, by utilizing the video from the camera, i.e., we are able to locate the spatiotemporal location of the registration number in the video. Secondly, to enhance its performance [2] actually solves a classification problem using a closed set of registration numbers to find the one with the maximum likelihood. This can be very restrictive, because it constantly requires an updated database of valid registration numbers; therefore it requires interconnection with other systems. which in turn increases the installation and maintenance costs. Furthermore [2] is unable to handle aircrafts that seek to avoid identification. Our method does not pose such restrictions, since it does not require any a-priori knowledge about the

available registration numbers. Finally [2] focuses on proposing a custom OCR method, without however providing evidence of any actual benefit compared to other OCR methods. In contrast, we use OCR as a service, thus benefitting from the constantly evolving open source and commercial OCR libraries. Here we describe how to do all the input preprocessing so that such libraries can provide a result close to optimal.

3. The OCR library

To extract the registration number, we use an OCR software library. Here we employ the algorithm of Tesseract open source engine, which is among the most popular open source libraries for OCR [16]. It is based on connected components and blob analysis. Blobs are organised in text lines which are broken into characters depending on their spacing. A final adaptive character classifier is used for providing classification results on both passes.

The OCR function can recognise text within image with a confidence rating, recognise text in regions of interest (ROI / Regions of interest), present words in bounding boxes and confidence rates, find and note text to an image. The input image may grayscale, colour or of binary type. Before starting the recognition process it uses the Otsu thresholding technique for converting the images to binary. For best results the letters have to be higher than 20 pixels and their maximum slope has to be $\pm 10\%$. The performance of this function is maximised when the text is placed in a uniform background. When the text is in a non-uniform background pre-processing of the image is needed. In the following we analyse how we extract the input to this module, so that it can provide useful results.

At this point we should clarify that the selection of the aforementioned OCR library is by no means restrictive. Any other such library providing similar functionality can be employed as well.

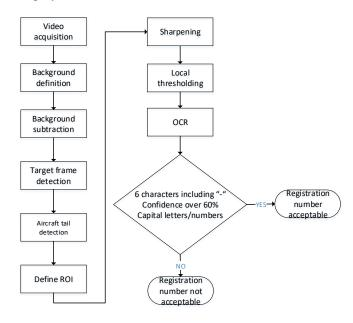


Fig. 2. Flow diagram of the proposed method

4. Proposed methodology

In this section we present the proposed methodology, which is summarized in the flow diagram in Fig. 2. The steps are analysed in the following:

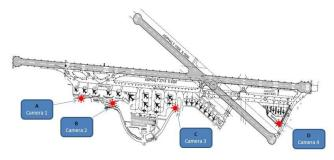


Fig. 3. Suggested points of cameras for the Heraklion airport

Video acquisition. Standard high-definition cameras are used for video acquisition. For a complete coverage several cameras must be deployed in the apron (see Fig. 3). This way there are no blind spots in the area of interest. In our feasibility study we used videos from a single viewpoint, since the results can be easily extended to simultaneous acquisition from multiple viewpoints.

Background definition. The background . (Fig. 4c) is represented by a single frame, which is acquired a few moments before the aircraft shows up in the camera. The background frame is extracted by measuring the amount of motion between consecutive frames, e.g., by simply using the sum of the absolute pixel differences. High motion leads to airplane detection, so we select one of the most recent frames, in which the motion is still close to minimum.

Background Subtraction. The background frame is simply subtracted from every following frame of the video (Fig. 5b), until the sum of the absolute pixel differences drops below a threshold, which signifies the disappearance of the plane. For each of those frames we simply calculate the number of pixels that do not belong to the background (foreground pixels). At this point we should mention that we don't need perfect foreground-background segmentation. We only need to detect the frame giving the maximum amount of foreground pixels, which can be simply extracted by that simple frame subtraction.

Target frame identification. The target frame is the frame with the largest part of the aircraft included. Since the registration number is always close to the vertical tail of the aircraft (fin) we need to focus on this area. The target frame is the one which includes the fin and the largest part of the aircraft. This typically happens when the amount of foreground pixels is maximised. Consequently, the best frame is the one which gives the highest number of foreground pixels when subtracted from the background frame (Fig. 4b, Fig. 5a-b).

Sharpening. A pre-processing is carried out to improve the sharpness of the image, which is crucial for the identification of the registration number characters (Fig. 5c). Here we use the contrast limited adaptive histogram equalization (CLAHE) [15] due to its efficiency and effectiveness. CLAHE operates on small regions in the image, called tiles, rather than the entire image. Each tile's contrast is enhanced, so that the histogram of the output region approximately matches the histogram specified by the cumulative distribution factor (CDF). The neighbouring tiles are then combined using bilinear interpolation to eliminate

artificially induced boundaries. The contrast, especially in homogeneous areas, can be limited to avoid amplifying any noise that might be present in the image.

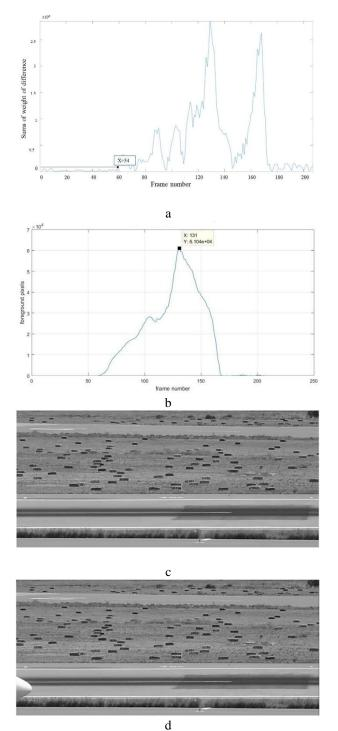


Fig. 4. a. Aircraft detection by consecutive frame difference. The activity is below threshold until frame 54 and increases after that frame. Frame 54 is thus selected as the background frame. The oscillations after frame 175, when the plane is gone, is due to the plane exhaust gas. b. Differences of the current from the background frame (frame 54); the maximum is detected in frame 131 c. the background frame 54 d. The frame 59 in which the plane enters the scene.




Fig. 5 Detection and processing of the target frame a. The optimal frame b. segmentation from the background c. ROI sharpening d. ROI local thresholding

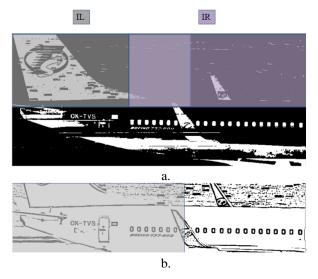
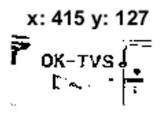


Fig. 6 a. Upper left (IL) and Upper right (IR) parts of image to be searched for the tail b. Tail image for further processing (shaded)

Local thresholding with integral images. To segment the registration number, we use an adaptive binarization algorithm which is based on Sauvola local thresholding method [17]. It is used to segment the local structures, such as letters and digits, from the background. It

uses integral images¹ to compute the mean and the variance in local windows. An example is presented in Fig. 5d. We also experimented with Otsu thresholding but the results were disappointing,, because we are not looking for two well separated brightness clusters – as the Otsu method assumes but for local brightness differences (letters and digits); therefore a local thresholding method is more applicable.

Aircraft tail detection. To limit the region of interest (ROI) and thus the scanning time we need to detect where the tail is. We compare the two upper parts in the image IL and IR (Fig. 6a). The one with the highest amount of foreground pixels contains the vertical tail of the aircraft depending on whether the aircraft goes from left to right or vice versa. This in turn decides which of the two parts (left or right) of the cropped image we will process further (Fig. 6b).



а	
u	

Possib	le Re	egistra	tions and	i Confid	dence Percentages
index:	20,	conf:	0.82287,	words:	F-GZTD
index:	21,	conf:	0.82287,	words:	F-GZTD
index:	25,	conf:	0.82287,	words:	F-GZTD
index:	26,	conf:	0.82287,	words:	F-GZTD
index:	27,	conf:	0.82287,	words:	F-GZTD
Aircra	ft Re	egistra	ation and	Origin	F-GZTD
' F:	rance	e'			
					i

Possible Registrations and Confidence Percenta	ages
Possible Registrations and Confidence Percenta WARNING: Not able to identify Aircraft Regist:	ration

С

Fig. 7. a. Sliding window over registration number b. Successful identification c. unsuccessful identification

Sliding window size definition. A scanning window is sliding over the selected part in the image reading possible numbers and letters (Fig. 7a)

The size of this scanning window depends on the camera zoom and the distance from the aircraft and can vary (e.g., in our experiment it was from 80x40pixels up to 300x150 pixels (see Table 1, Table 2) depending on the camera and lens type). It is set empirically during the system setup, so that it can include the registration numbers in all cases.

OCR. This function receives as input all sliding windows sequentially. The registration numbers are considered valid when specific rules are satisfied (Fig. 7b-c). These rules are:

a) 6 characters including "-"

b) Confidence over a certain threshold

c) Only capital letters

From these registrations only the most frequently recognised one is accepted as the aircraft's registration number.

Additional services. When we have the aircraft's registration number there are several additional services that can be provided. One of them is to provide the country of the aircraft by associating the identified prefix with a database of country-specific prefixes. For example "SX" refers to Greece, "OO" to Belgium, "G" to Germany and so on.

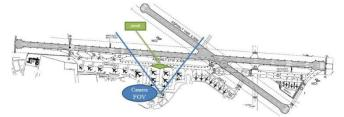


Fig. 8. Camera Field of view during our experiments in Nikos Kazantzakis Airport of Heraklion

5. Experimental results

To examine the effectiveness of the algorithm, high definition video of the actual movements of Nikos Kazantzakis airport of Heraklion was recorded. The time period was from May 2015 to August 2017. For each setting a single camera was used, which was installed on the airport control tower (Fig. 8). We used a standard PC (with AMD Phenom II X4 955, operating at 3,2 GHz with 4GB RAM) with the Matlab OCR, which employs the Tesseract library. The cameras used were: Canon EOS 500d, Sony DCR-SR35, Panasonic Lumix DMC-TZ20.

The videos were recorded in daytime and mostly in sunshine. The method is expected to work at night as long as there is appropriate illumination. Clearly, under this setting we expect deterioration of the results under adverse weather conditions such as heavy rain or fog. The target frame is expected to be detected in most cases, however the visibility of the registration number can be seriously affected, and the OCR task can become difficult.

Table 1 presents a sample of successful results of the algorithm. The tail numbers were 100% correctly located after successful detection of the tail, which is the core of the proposed method. The OCR library that we used had a 94.69% success in identifying the individual characters. 72.5% of the full aircraft registration numbers were perfectly identified. The errors are not due to our method per se, but due to the image quality (affected by installation restrictions of our experimental system) and the employed OCR library. Tesseract was free and easy to integrate, but is known to have problems with noisy images [18]. Other libraries can be used instead (see, e.g., [19] for a list of state-of-the-art OCR software products and their performance evaluation).

The total results are presented in Appendix I. In Table 2 a sample of partially successful results are shown. In this table there some cases of not fully successful registration match. Most common mistakes are shown in Table 3.

¹ An integral image is described as an image in which the intensity at a pixel position is equal to the sum of the intensities of all the pixels above and to the left of that position in the original image

The time spent for video processing during the plane pass varied from 20 to 55 seconds on a standard laptop PC (Intel i5 CPU and 4 GB RAM) using MATLAB. That depended on the identified ROI, which in turn depended on the size of the plane. It also depended on the sliding window size, which in turn depended on the zoom of the camera used in the specific configuration. Sizes between 50x100 and 100x200 pixels were used. We tried to avoid using very big ROIs not only because of performance issues, but also because the flag sign next to the registration number could occasionally confuse the OCR and thus should be better excluded from the ROI.

Our main difference with [2] is that we process the whole video to detect the target frame, which is the one depicting the full tail of the aircraft and we are 100% successful in that. Table 4 shows a detailed comparison of our approach with the one described in [2]. We should note here that the accuracy results are not directly comparable due to the different databases used and due to the fact, that [2] uses prior information about the full set of possible registration numbers, which we don't do.

The videos captured and images from the results can be freely downloaded².

Table 1: Examples of Successful results. video (mp4): The name of the file and also the name of the folder with video and photos from the results found conf: the confidence percentage (%) of the result according to ocr command of Matlab. reg result: the resulted registration. correct reg: the correct registration. suc: Success rate (%) reading of the registration. Calculated as a fraction of correct letters out of 6. country result: resulted registration

Video	Conf (%)	Registr. result	Correct Registr.	Country result
AEE_18	79	SX-DVG	SX-DVG	Greece
BER_22	82	D-ABFZ	D-ABFZ	Germany
BER_5	84	HB-IOS	HB-IOS	Switzerland
LLC_9	71	SP-HAF	SP-HAF	Poland
MAV_3	83	SX-MAR	SX-MAR	Greece
TVS_308	78	YL-LCM	YL-LCM	Latvia
CND_301	81	CS-TQU	CS-TQU	Portugal
SWG_2	88	OK-TVV	OK-TVV	Czech Rep.
TRA_5	78	PH-HZJ	PH-HZJ	Netherlands
ELY_401	83	4X-EAK	4X-EAK	Israel
ENT_401	77	SP-ENV	SP-ENV	Poland
FPO_401	83	F-GZTD	F-GZTD	France

6. Discussion

In our experiments, most videos were acquired during daytime with good weather conditions. However, there were several factors that affected adversely the recognition process (see problems in Table 2).

We used off-the-self consumer cameras, with rather cheap lenses, which did not facilitate optimal video capture.

The camera was placed inside the air traffic control tower due to available space for testing and calibrating. The optimum and also suggested spot is on board the light poles in the airport apron. Thus, there always be enough light to capture the requested video. This wasn't possible to put to test for the time being since due to restrictions by the Civil Aviation Authorities. By installing the cameras on the light poles we can achieve weather immunity, since even fog or heavy rain or even night time could do little to lower the recognition results. This is due to the proximity of the camera and taxing aircraft (about 80 to 100m). Given the fact that few airports in the world have the facilities to allow an aircraft landing with visibility with less than 200 meters (Runway Visibility Range <200m), this prospect covers many airports worldwide.

Table 2: Partially successful results. video (mp4): The name of the file and also the name of the folder with video and photos from the results found conf: the confidence percentage (%) of the result according to ocr command of Matlab. reg result: the resulted registration. correct reg: the correct registration. suc: Success rate (%) reading of the registration. Calculated as a fraction of correct letters out of 6. country result: resulted registration country. correct country: correct registration country.

Video	Conf (%)	Reg result	Correc t Reg	Countr y result	Correct Country
AEE_1 2	71	SX- D <mark>E</mark> F	SX- D <mark>G</mark> F	Greece	Greece
AEE_6	66	S <mark>K</mark> - DV <mark>D</mark>	SX- DV <mark>Q</mark>	-	Greece
BAL_2	75	<mark>V</mark> L- BBS	<mark>Y</mark> L- BBS	-	Latvia
BIE_2	81	F- GVA <mark>D</mark>	F- GVA <mark>O</mark>	France	France
EXS_4	65	E- ASX <mark>E</mark>	D- ASX <mark>B</mark>	-	Germa- ny
EZY_5	83	G- EZ <mark>D</mark> L	G- EZ <mark>O</mark> L	UK	UK
ORE_1 01	73	V <mark>D</mark> - <mark>I</mark> WJ	V <mark>Q</mark> - BWJ	-	Turcs & Caicos
LLC_2 01	77	LY- S <mark>F</mark> G	LY- S <mark>P</mark> G	Lithua- nia	Lithua- nia
AFL_2 01	76	V <mark>D</mark> - BWE	V <mark>Q</mark> - BWE	-	Turcs & Caicos
TVS_3 07	760	<mark>U</mark> K- TV <mark>F</mark>	<mark>O</mark> K- TV <mark>P</mark>	Uzbeki- stan	Austria

Moreover, the tower glass anti-sun membranes reduced the sharpness of the video. This could be avoided by mounting the camera on the exterior of the control tower. However, that could cause vibrations in many cases due to wind, therefore a good fixation would be required.

The angle of reception was many times to blame for some poor results. The optimum angle would be within the

² The following link is provided for review purposes, (a more official link will be given upon acceptance).

 $https://drive.google.com/open?id{=}0B7 ovGz8kDXBibnFnX1ppTkVfSlE$

 $90\pm10^{\circ}$ angle field of view relative to the aircraft movement but many times this wasn't feasible due to obstacles (parked aircraft and other vehicles in the apron).

To achieve optimum results some additional points have to be noticed. The taxiing aircraft's view should at no time be affected by parked aircrafts, while other aircraft lights should not occlude the camera, e.g., when they exit from the runway. Another factor is the speed of the aircraft, that must be relevant to the sampling of the camera so that satisfactory images are produced. (About 25fps - 40knots). The speed limit in the apron for the aircrafts is 20 knots.

In practice, considering the above restrictions, the results were quite satisfactory. Under most circumstances, during the day, with both high definition cameras (HD) an average 78.43% confidence that the registration number was found, was achieved and managed to read the digits in the right order in 94.69% of cases.

Table 3: Most common mistak	es
-----------------------------	----

Correct digit	Mistaken for
0	U, D
Q	D
Х	A, K, E
В	E
V	Y
Р	F
S	E
5	S

7. Conclusion and future work

We proposed a computer vision-based system for the identification of aircraft registration numbers in the airport environment. Taking into account the minimum system requirements (off-the-shelf cameras with a standard PC running rather simple code), the system may provide a very cheap alternative to expensive aircraft identification systems. This feasibility study may motivate the development of more elaborate systems towards this direction.

Some of the possible future developments may be:

• Use of a fixed position video recording system specialised for monitoring moving objects.

• Development and testing for operation under adverse weather conditions.

• Development of user-friendly interface.

• Integration with airport collaborative decisionmaking systems to confirm registration numbers and optimise results, eventually using voice data from the control tower, to produce a complete picture of traffic at an airport.

• Implementation of camera network in an airport to achieve full area, real time registration scanning and consequently produce a low-cost airport surface movement ground control system.

REFERENCES

[1] "ICAO," INTERNATIONAL CIVIL AVIATION ORGANIZATION, 2015. [Online]. Available: http://www.icao.int. [2] A. Berlanga, J. A. Besada, J. G. Herrero, J. M. Molina, J. I. Portillo and J. R. Casar, "Aircraft identification integrated into an airport surface surveillance video system," Machine Vision and Applocations, vol. 15, no. No. 3, pp. 164-171, July 2004.

[3] S. Ali and M. Choudhry, "A generalized higher order neural network for aircraft recognition in a video docking system," Neural Comput & Applic, pp. 19-21, 2010.

[4] A. Berlanga, J. Garcia-Herrero, J. Molina, J. Besada and J. Portillo, "OCR parameters tuning by means of evolution strategies for aircraft's tail number recognition," in Evolutionary Computation, Honolulu, 2002.

[5] J. Besada, J. Garcia, M. Portillo, M. J., A. Varona and G. Gonzalez, "Airport surface surveillance based on video images," IEEE Transactions on Aerospace and Electronic systems, vol. 41, no. 3, pp. 1075-1082, July 2005.

[6] S. Dudani, K. Breeding and R. McGhee, "Aircraft Identification by Moment Invariants," IEEE Transactions on Computers, Vols. C-26, no. 1, pp. 39-46, Jan. 1977.

[7] N. Pavlidou, N. Grammalidis, K. Dimitropoulos, D. Simitopoulos, A. Gilbert, E. Piazza, C. Herrlich, R. Heidger and M. Strintzis, "IST INTERVUSE project: Intergrated radar, flight plan and digital video data fusion for A-SMGCS," in ITS in Europe Congress, Budapest, 2004.

[8] S. Jeremy, "Application of an image feature network-based object recognition algorithm to aircraft detection and classification," in Automatic Target Recognition XXIV, Baltimore, Maryland, US, 2014.

[9] Eurocontrol, "Advanced Surface Movement Guidance and Control System (A-SMGCS)," 2013. [Online]. Available: http://www.skybrary.aero.

[10] Eurocontrol, "Surface Movement Radar," ACDM. [Online].

[11] Eurocontrol, "Automatic Dependent Surveillance Broadcast (ADS-B)," [Online].

[12] "INTERVUSE," Intergrated Radar, Flight Plan and Digital Video Data Fusion for SMGCS, 2012. [Online]. Available: http://www.iti.gr/intervuse.

[13] D. Thirde, M. Borg and J. Ferryman, "A Real-Time Scene Understanding System for Airport Apron Monitoring," ORION Group, INRIA Sophia-Antipolis, France, 2004.

[14] S. Hudson and D. Psaltis, "Correlation filters for aircraft identification from radar range profiles," IEEE Trans. on Aerospace and Electronic Systems, 29(3), 741-748, 1993.

[15] F. Saghafi, S. M. Khansari Zadeh and V. Etminan Bakhsh, "Aircraft Visual identification by neural networks," J. of Aerospace Science and Technology, 5(3), 123-128, 2008.

[16] Ray Smith, "An Overview of the Tesseract OCR Engine," in Int. Conference on Document Analysis and Recognition, 2007.

[17] F. Shafait, D. Keysers and B. B. Thomas, "Efficient Implementation of Local Adaptive Thresholding Techniques Using Integral Images," 2008.

[18] Helinski, M., Kmieciak, M., Parkola, T., 2012. Report on the comparison of Tesseract and ABBYY FineReader OCR engines, IMPACT technical report, 2012

[19] A. Rivera, Best document scanning services, [Online]. Available:

https://www.business.com/categories/document-scanning-services/

8. Appendix I

 Table 4a The full results for the whole database

	video (mp4)	Reg Result		correct registration	success (:/6 digits) %	country result	correct country
1	AEE_12	SX-DEF	71,00%	SX-DGF	83,33%	Greece	Greece
2	AEE_18	SX-DVG	79,00%	SX-DVG	100,00%	Greece	Greece
3	AEE_19	SX-DGI	81,00%	SX-DGI	100,00%	Greece	Greece
4	AEE_2	SX-DST	73.56%	SX-DGT	83,33%	Greece	Greece
5	AEE_20	SX-DVX	76,00%	SX-DVX	100,00%	Greece	Greece
6	AEE_29	SX-DES	72,00%	SX-DGS	83,33%	Greece	Greece
7	AEE_6	SK-DVD	66,36%	SX-DVQ	66,67%	-	Greece
8	AEE_9	SX-DVV	75,00%	SX-DVV	100,00%	Greece	Greece
9	AFL_2	VP-BUS	73,00%	VP-BOS	83,33%	Bermuda	Bermuda
10	ALS_1	EC-LNC	87,00%	EC-LNC	100,00%	Spain	Spain
11	BAL_2	VL-BBS	75,00%	YL-BBS	83,33%	-	Latvia
12	BBG_1	EX-TLE	70,00%	SX-TZE	66,67%	Kyrgyzstan	Greece
13	BER_22	D-ABFZ	82,50%	D-ABFZ	100,00%	Germany	Germany
14	BER_5	HB-IOS	84,00%	HB-IOS	100,00%	Switzerland	Switzerland
15	BER_6	HB-XOF	60,00%	HB-IOP	66,67%	Switzerland	Switzerland
16	BIE_1	F-GVAP	75,00%	F-GVAP	100,00%	France	France
17	BIE_2	F-GVAD	81,00%	F-GVAO	83,33%	France	France
18	BIE_8	F-HCOA	76,00%	F-HCOA	100,00%	France	France
19	CFG_6	D-AJCF	66,50%	D-AICF	83,33%	Germany	Germany
20	CFG_8	D-AICL	75,00%	D-AICL	100,00%	Germany	Germany
21	EDW_6	HB-IHZ	83,00%	HB-IHZ	100,00%	Switzerland	Switzerland
22	EXS_4	E-ASXE	65,00%	D-ASXB	66,67%	-	Germany
23	EZY_5	G-EZDL	83,00%	G-EZOL	83,33%	UK	UK
24	FPO_6	F-GZTC	80,00%	F-GZTC	100,00%	France	France
25	LLC_5	SP-HAF	75,00%	SP-HAF	100,00%	Poland	Poland
26	LLC_7	SP-HAG	72,00%	SP-HAG	100,00%	Poland	Poland
27	LLC_8	SP-HAD	74,00%	SP-HAD	100,00%	Poland	Poland
28	LLC_9	SP-HAF	71,00%	SP-HAF	100,00%	Poland	Poland
29	MAV_3	SX-MAR	83,00%	SX-MAR	100,00%	Greece	Greece
30	SEH_1	SX-LDS	83,00%	SX-LOS	83,33%	Greece	Greece
31	SWG_2	OK-TVV	88,00%	OK-TVV	100,00%	Czech Republic	Czech Republic
32	TCW_1	OD-TCV	81,00%	OO-TCV	83,33%	Lebanon	Austria
33	TFL_1	PH-HZG	84,00%	PH-HZG	100,00%	Nederlands	Nederlands
34	TOM_2	G-DBVF	77,00%	G-OBYF	66,67%	UK	UK
35	TOM_3	G-TAID	68,00%	G-TAWD	83,33%	UK	UK
36	TRA_5	PH-HZJ	78,00%	PH-HZJ	100,00%	Nederlands	Nederlands

Table 4bThe full results for the whole database

37	TRA_6	F-GZHB	85,00%	F-GZHB	100,00%	France	France
38	TRA_7	PH-HZJ	86,00%	PH-HZJ	100,00%	Nederlands	Nederlands
39	TRA_8	PH-HZJ	82,00%	PH-HZJ	100,00%	Nederlands	Nederlands
40	TUI_10	D-ATUQ	63,00%	D-ATUQ	100,00%	Germany	Germany
41	TUI_13	D-ATUI	80,00%	D-ATUI	100,00%	Germany	Germany
42	TUI_32	D-ANLK	78,00%	D-AHLK	83,33%	Germany	Germany
43	TUI_34	D-ABKI	69,00%	D-ABKI	100,00%	Germany	Germany
44	TUI_35	D-AMFV	77,00%	D-AHFV	83,33%	Germany	Germany
45	TUI_6	G-TAII	75,00%	G-TAWI	83,33%	Germany	Germany
46	TUI_7	D-AEKI	69,00%	D-ABKI	83,33%	Germany	Germany
47	TVS_1	OK-TVS	83,00%	OK-TVS	100,00%	Czech Republic	Czech Republic
48	TVS_31	OK-YVS	73,00%	OK-TVS	83,33%	Czech Republic	Czech Republic
49	TVS_4	OK-TSJ	79,00%	OK-TSJ	100,00%	Czech Republic	Czech Republic
50	TVS_4	OK-TSJ	84,00%	OK-TSJ	100,00%	Czech Republic	Czech Republic
51	XLF_11	F-HAXL	79,00%	F-HAXL	100,00%	France	France
52	XLF_4	F-HAXL	78,00%	F-HAXL	100,00%	France	France
53	TVS_102	OK-TVM	70,00%	OK-TVM	100,00%	Czech Republic	Czech Republic
54	ORE_101	VD-IWJ	73,00%	VQ-BWJ	66,67%	-	Turcs & Caicos
55	LLC_201	LY-SFG	77,00%	LY-SPG	83,33%	Lithuania	Lithuania
56	AFL_201	VD-BWE	76,00%	VQ-BWE	83,33%	-	Turcs & Caicos
57	AEE_301	SX-DVU	78,00%	SX-DVU	100,00%	Greece	Greece
58	AEE_302	SX-DVG	82,00%	SX-DVG	100,00%	Greece	Greece
59	AEE_303	SX-DGE	77,00%	SX-DGE	100,00%	Greece	Greece
60	AEE_306	SX-DVH	84,00%	SX-DVH	100,00%	Greece	Greece
61	AEE_307	SX-DVI	79,00%	SX-DVW	83,33%	Greece	Greece
62	AEE_310	SX-DVT	74,00%	SX-DVY	83,33%	Greece	Greece
63	AEE_311	SX-DVM	70,00%	SX-DVM	100,00%	Greece	Greece
64	AEE_203	SX-DVY	79,00%	SX-DVY	100,00%	Greece	Greece
65	AEE_205	SX-DEV	73,00%	SX-DGV	83,33%	Greece	Greece
66	AUA_302	OE-LDE	86,00%	OE-LDE	100,00%	Austria	Austria
67	BEL_301	OO-SNG	76,00%	OO-SNG	100,00%	Belgium	Belgium
68	BER_302	D-AECK	71,00%	D-ABCK	83,33%	Germany	Germany
69	BMS_201	YR-AMB	79,00%	YR-AMB	100,00%	Romania	Romania
70	BMS_302	VR-AMB	80,00%	YR-AMB	83,33%		Romania
71	BPA_301	I-EPAG	79,00%	I-BPAG	83,33%	Italy	Italy
72	CND_301	CS-TQU	81,00%	CS-TQU	100,00%	Portugal	Portugal
73	DLH_301	D-AIPC	80,00%	D-AIPC	100,00%	Germany	Germany
74	ELB_301	LY-GGC	67,00%	LY-GGC	100,00%	Lithuania	Lithuania
75	ELB_302	LY-GGC	73,00%	LY-GGC	100,00%	Lithuania	Lithuania
76	EXS_201	D-ASXK	76,00%	D-ASXK	100,00%	Germany	Germany

Table 4c The full results for the whole database

77	EZY_301	G-EZBM	73,00%	G-EZBM	100,00%	UK	UK
78	FPO_302	F-GZTA	85,00%	F-GZTA	100,00%	France	France
79	GWI_301	D-AIPY	70,00%	D-AIPY	100,00%	Germany	Germany
80	ISS_301	EI-FFK	75,00%	EI-FFK	100,00%	Eire	Eire
81	LLC_301	D-ASPG	70,00%	D-ASPG	100,00%	Germany	Germany
82	LLC_303	LY-ONJ	85,00%	LY-ONJ	100,00%	Lithuania	Lithuania
83	SEH_303	SX-LUS	82,00%	SX-LOS	83,33%	Greece	Greece
84	SEH_304	SA-DIQ	58,00%	SX-DIQ	83,33%	-	Greece
85	SEH_305	SX-DIQ	80,00%	SX-DIQ	100,00%	Greece	Greece
86	SVR_302	VD-BSR	74,00%	VQ-BSR	83,33%	-	Bermuda
87	TCW_301	G-TCDN	81,00%	G-TCDN	100,00%	UK	UK
88	TRA_302	PH-HZJ	85,00%	PH-HZJ	100,00%	Nederland	Nederland
89	TUI_303	D-ATUE	77,00%	D-ATUC	83,33%	Germany	Germany
90	TUI_304	D-ATUP	79,00%	D-ATUP	100,00%	Germany	Germany
91	TVS_301	YL-LCD	79,00%	YL-LCD	100,00%	Latvia	Latvia
92	TVS_305	G-FJVE	79,00%	G-FJVE	100,00%	UK	UK
93	TVS_307	UK-TVF	76,00%	OK-TVP	66,67%	Uzbekistan	Austria
94	TVS_308	YL-LCM	78,00%	YL-LCM	100,00%	Latvia	Latvia
95	AEE_401	SX-DVM	80,00%	SX-DVM	100,00%	Greece	Greece
96	AEE_402	SX-DVU	85,00%	SX-DVU	100,00%	Greece	Greece
97	AEE_403	SX-DGN	79,00%	SX-DGN	100,00%	Greece	Greece
98	AEE_406	SX-DVS	84,00%	SX-DVS	100,00%	Greece	Greece
99	AEE_407	EX-DGL	75,00%	SX-DGL	83,33%	Kyrgyzstan	Greece
100	BAL_401	G-GATL	76,00%	G-GATL	100,00%	UK	UK
101	COB_401	SB-DCR	80,00%	5B-DCR	83,33%	-	Cyprus
102	ELY_401	4X-EAK	83,00%	4X-EAK	100,00%	Israel	Israel
103	ENT_401	SP-ENV	77,00%	SP-ENV	100,00%	Poland	Poland
104	FPO_401	F-GZTD	83,00%	F-GZTD	100,00%	France	France
105	AEE_801	SX-DGX	84,00%	SX-DGX	100,00%	Greece	Greece
106	AEE_802	SX-DVW	78,00%	SX-DVW	100,00%	Greece	Greece
107	AEE_803	SX-DVM	78,00%	SX-DVM	100,00%	Greece	Greece
108	AEE_807	SX-DGZ	81,00%	SX-DGZ	100,00%	Greece	Greece
109	AEE_811	SX-DVJ	89,00%	SX-DVJ	100,00%	Greece	Greece
110	AEE_812	SX-DGJ	89,00%	SX-DGJ	100,00%	Greece	Greece
111	AVL_001	YU-ANJ	91,00%	YU-ANJ	100,00%	Serbia	Serbia
112	BBG_901	9H-TAS	81,00%	9H-TAS	100,00%	Malta	Malta
113	BBG_902	9H-TAS	82,00%	9H-TAS	100,00%	Malta	Malta
114	BEL_801	OO-SSI	85,00%	OO-SSI	100,00%	Belgium	Belgium
115	ELB_701	LY-LGC	81,00%	LY-LGC	100,00%	Lithuania	Lithuania
116	ELB_703	LY-GGC	90,00%	LY-GGC	100,00%	Lithuania	Lithuania
117	EZY_801	G-EZTM	81,00%	G-EZTM	100,00%	UK	UK

 Table 4d The full results for the whole database

118	EZY_802	G-EZTM	77,00%	G-EZTM	100,00%	UK	UK
119	FPO_501	F-GZTM	83,00%	F-GZTM	100,00%	France	France
120	FPO_502	F-GZTS	77,00%	F-GZTS	100,00%	France	France
121	FPO_503	F-GZTS	82,00%	F-GZTS	100,00%	France	France
122	GMI_801	D-ASTF	77,00%	D-ASTF	100,00%	Germany	Germany
123	GMI_802	D-ASTU	86,00%	D-ASTU	100,00%	Germany	Germany
124	TRA_803	F-HTVB	76,00%	F-HTVB	100,00%	France	France
125	STE_101	YR-SEA	87,00%	YR-SEA	100,00%	Romania	Romania
126	TRA_805	PH-HZO	85,00%	PH-HZO	100,00%	Nederlands	Nederlands
127	TRA_806	PH-GUV	86,00%	PH-GUV	100,00%	Nederlands	Nederlands
128	TRA_807	F-GZHR	84,00%	F-GZHR	100,00%	France	France
129	TUI_803	G-OBYE	74,00%	G-OBYE	100,00%	UK	UK
130	TVS_801	OK-TVO	74,00%	OK-TVO	100,00%	Czech Republic	Czech Republic
131	TVS_808	OM-GTF	85,00%	OM-GTF	100,00%	Slovakia	Slovakia
132	UTA_001	VP-BVL	90,00%	VP-BVL	100,00%	Bermuda	Bermuda
133	AUA_901	OE-LBS	92,00%	OE-LBS	100,00%	Austria	Austria
134	BBG_911	9H-TAS	72,00%	9H-TAS	100,00%	Malta	Malta
135	ELB_901	LY-GGC	84,00%	LY-GGC	100,00%	Lithuania	Lithuania
136	AZA_901	VQ-BJK	78,00%	VG-BJK	83,33%	-	Bermuda
137	AZI_901	LZ-CGW	70,00%	LZ-CGW	100,00%	Bulgaria	Bulgaria
138	EXS_901	D-ASXU	80,00%	D-ASXQ	83,33%	Germany	Germany
139	LLC_901	SP-HAG	81,00%	SP-HAG	100,00%	Poland	Poland
140	LLC_904	OK-TVL	91,00%	OK-TVL	100,00%	Czech Republic	Czech Republic
141	TVS_807	OM-GTF	72,00%	OM-GTF	100,00%	Slovakia	Slovakia
142	EXS-903	VQ-BJK	84,00%	VQ-BJK	100,00%	Bermuda	Bermuda
143	AEE_905	SX-DVR	78,00%	SX-DVR	100,00%	Greece	Greece
144	AEE_906	SX-DGS	78,00%	SX-DGS	100,00%	Greece	Greece
145	BBG_903	9H-TAS	88,00%	9H-TAS	100,00%	Malta	Malta
146	BBG_904	9H-NOA	85,00%	9H-NOA	100,00%	Malta	Malta
147	BEL_901	OO-SSM	75,00%	OO-SSM	100,00%	Belgium	Belgium
148	BPA_901	EI-CSI	88,00%	EI-CSI	100,00%	Eire	Eire
149	CND_902	PH-HSF	78,00%	PH-HSF	100,00%	Nederlands	Nederlands
150	EWG_902	D-AEER	50,00%	D-AEWR	83,33%	Germany	Germany
151	EXS_905	D-ASXA	78,00%	D-ASXA	100,00%	Germany	Germany
152	EZY_901	3-EZPV	73,00%	G-EZPV	83,33%	-	UK
153	NLY_901	HB-JOX	87,00%	HB-JOX	100,00%	Switzerland	Switzerland
154	NWS_906	VG-BDZ	78,00%	VQ-BDZ	83,33%	-	Bermuda
155	TRA_903	F-GZHY	85,00%	F-GZHY	100,00%	France	France
156	TRA_904	PH-HZJ	70,00%	PH-HZJ	100,00%	Nederlands	Nederlands
157	TUI_801	G-TAWS	86,00%	G-TAWS	100,00%	UK	UK
158	WHI_102	ES-SAO	86,00%	ES-SAQ	83,33%	Estonia	Estonia

159	WHI_104	SE-RKA	78,00%	SE-RKA	100,00%	Sweden	Sweden
160	AEE_804	SX-DVH	74,00%	SX-DVW	83,33%	Greece	Greece